7.87± acres Winter Springs, FL





LOCATION

Property located along the south side of Orange Avenue within the City of Winter Springs Town Center, adjacent to Winter Springs High School and Lake Jesup. Just two miles east of the property is the major transportation linkage SR 417/SR 434 interchange.

SIZE

 $7.87 \pm acres$

PRICE REDUCED

NOW: \$1,800,000 - 28% REDUCED!

WAS: \$2,500,000

ZONING/FLU

Town Center

ROAD FRONTAGE

510'± Orange Avenue

UTILITIES

All available on site.

NEARBY SCHOOLS

Excellent public school district! Ratings: Winter Springs High School - B; Indian Trails Middle School - A; Keeth Elementary School - B

DESCRIPTION

Originally planned as a 100± (13 units/acre) townhome subdivision known as Artesian Park at Winter Springs. The site is rectangular-shaped and cleared, with potential second story views of Lake Jesup. Excellent walkability to the town center shopping district, high school and trails.

Offering subject to errors, omission, prior sale or withdrawal without notice

— Commercial Real Estate Investments | Management | Brokerage | Development | Land

Maury L. Carter & Associates, Inc. 407-422-3144 | www.maurycarter.com





 $7.87 \pm acres$ Winter Springs, FL



Maury L. Carter & Associates, Inc.: Licensed Real Estate Broker



PROPERTY MAP

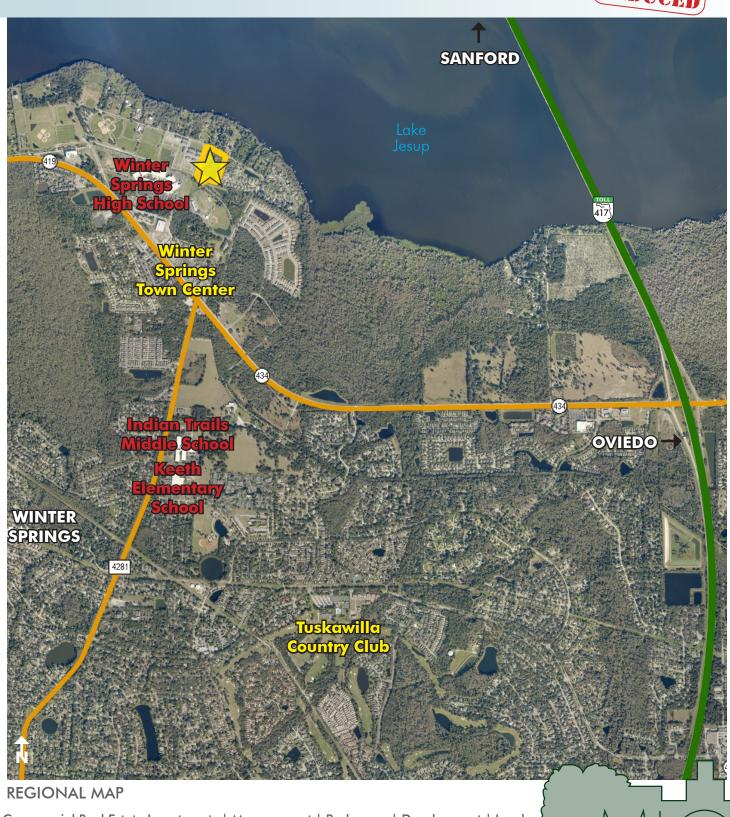
— Commercial Real Estate Investments | Management | Brokerage | Development | Land

Maury L. Carter & Associates, Inc. 407-422-3144 | www.maurycarter.com

 $7.87 \pm acres$ Winter Springs, FL



Maury L. Carter & Associates, Inc.^{5,6} Licensed Real Estate Broker



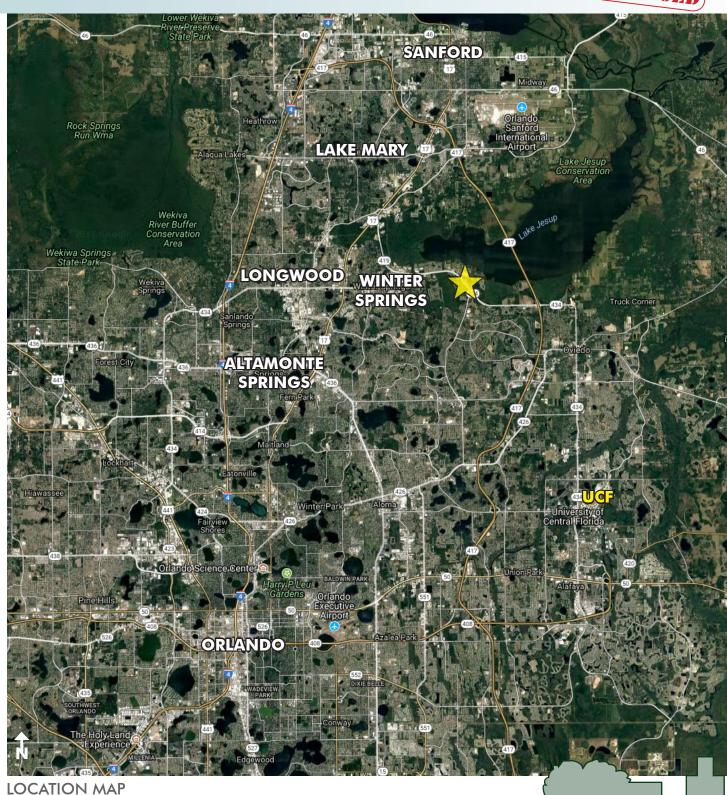
— Commercial Real Estate Investments | Management | Brokerage | Development | Land -

Maury L. Carter & Associates, Inc. 407-422-3144 | www.maurycarter.com

7.87± acres Winter Springs, FL



Maury L. Carter & Associates, Inc.^{s.}



— Commercial Real Estate Investments | Management | Brokerage | Development | Land -

Maury L. Carter & Associates, Inc. 407-422-3144 | www.maurycarter.com

7.87± acres Winter Springs, FL



Comprehensive Plan - Goals, Objectives & Policies Specifically Addressing the Town Center District

FUTURE LAND USE ELEMENT

GOAL 1: Quality of Life. To ensure that the character, magnitude, and location of all land uses provides a system for orderly growth and development (as defined in sections 163.3221 and 380.04, Florida Statutes) that achieves a balanced, natural, energy efficient, and economic environment, and enhances the quality of life of all residents throughout and beyond the 2030 planning horizon.

Objective 1.1 Land Use Categories and Future Land Use Map - 2030. The City shall maintain regulations for land use categories and a Future Land Use Map - 2030 (Map I-1) to ensure the coordination of future land uses with existing and adjacent land uses.

Policy 1.1.1: Land Use Categories. Identify appropriate locations for the following land use categories:

Land Use Categories	Maximum Density/Intensity
Town Center District	36.0 dwelling units per gross acre or 2.0 FAR

Policy 1.4.2: Higher Density Infill. Encourage compatible infill and higher density and intensity development within the Town Center and the U.S. 17-92 CRA Corridor. Minimize adverse impacts to adjacent established residential neighborhoods through site layout, orientation of buildings, and a transition of densities. (Cross Reference: See Housing Element, Policy 1.1.8)

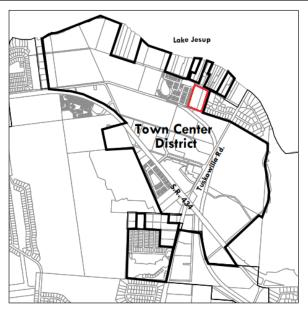
Policy 1.4.3: Public Services and Facilities. Work to ensure the availability of public services and facilities to accommodate development in the Town Center and Greeneway Interchange District.

GOAL 2: Town Center. The City seeks to create a Town Center based upon traditional design standards for development that will become the identifying focus of the City's downtown and contribute to an increased and diversified tax base for the City. The primary purpose of the Town Center shall be to create an economically successful, vibrant, aesthetic, compact, multimodal, diverse, mixed use (including horizontal and vertical integration of uses) neo-traditional urban environment, designed on a pedestrian scale and with a pedestrian orientation. The Town Center is to be a place where people can reside in a mix of single and multiple family dwellings, work, gather to shop, relax, recreate, be entertained, attend community events, and enjoy the natural beauty of lands located in the Town Center. The Town Center should be created through public and private investment and development.

Objective 2.1 Location. The Town Center should be generally centered around the intersection of S.R. 434 and Tuskawilla Road, as depicted on the City's Future Land Use Map - 2030. Existing public facilities such as the City Hall, Winter Springs High School, Central Winds Community Park, and the U. S. Post Office are included within the Town Center designation.

Policy 2.1.1: Future Land Use Map Designation. Revise the Future Land Use Map - 2030, as needed from time to time, to designate land "Town Center" consistent with the Objective.

WINTER SPRINGS TOWN CENTER DISTRICT



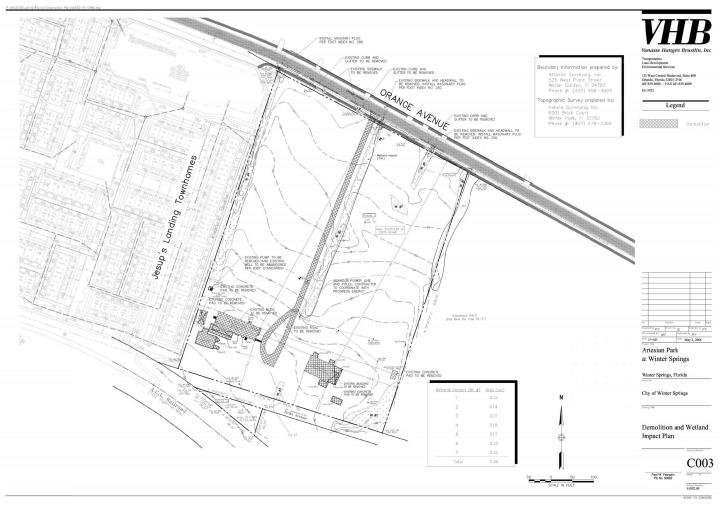
- Commercial Real Estate Investments | Management | Brokerage | Development | Land

Maury L. Carter & Associates, Inc. 407-422-3144 | www.maurycarter.com



7.87± acres Winter Springs, FL





ARTESIAN PARK - SURVEY

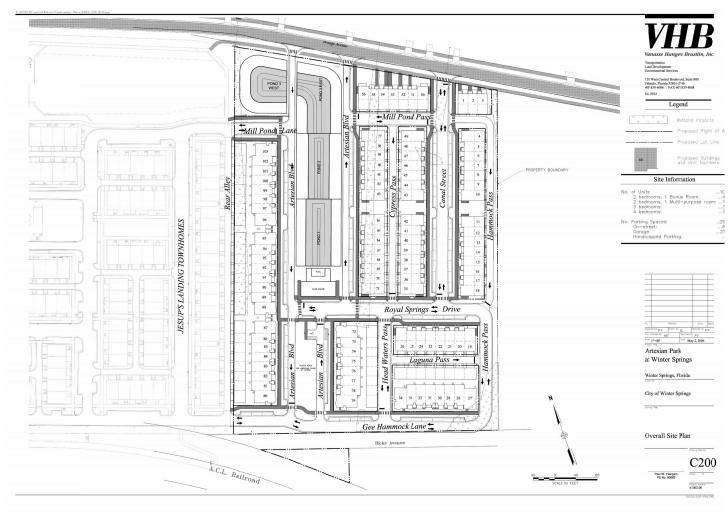
nd

Maury L. Carter & Associates, Inc.™

Licensed Real Estate Broker

7.87± acres Winter Springs, FL





ARTESIAN PARK - SITE PLAN

nent | Land

Maury L. Carter & Associates, Inc.™
Licensed Real Estate Broker

— Commercial Real Estate Investments | Management | Brokerage | Development | Land -